PHYSICAL, ACADEMIC AND SUPPORT FACILITIES

(CLASSROOMS, LABORATORIES, LIBRARY, SPORTS COMPLEX, COMPUTERS ETC.)


LIBRARY-BOTANY



Local 03:40:07 PM GMT 10:10:07 AM

Altitude 178.6 meters Thursday, 23-12-2021

CCTV SURVEILLANCE



DRINKING WATER FACILITY



COMMON FACILITIES



62WC+R5C, Bhagat Ki Kothi, Jodhpur, Rajasthan 342001, India

Latitude 26.2471177°

Local 03:44:52 PM GMT 10:14:52 AM Longitude 73.0203946°

Altitude 0 meters Thursday, 23-12-2021

PARKING AREA



बॉटनिकल डिपार्टमेंट, Botony Department, New Campus Rd, Bhagat Ki Kothi, Jodhpur, Rajasthan 342001, India

Latitude 26.24733677°


Local 04:06:39 PM GMT 10:36:39 AM Longitude 73.02016964°

Altitude 179.99 meters Thursday, 23-12-2021

POWER GENERATOR FACILITY



NURSERY



SMARTBOARD AND IFP, SMART CLASSROOMS

💽 GPS Map


Camera Lite

Latitude 26.2474587°

Local 03:46:50 PM GMT 10:16:50 AM Longitude 73.0206166°

62WC+W6P, Bhagat Ki Kothi, Jodhpur, Rajasthan 342001, India

Altitude 179.1 meters Thursday, 23-12-2021



62X9+RXC, Air Force Area, Jodhpur, Rajasthan 342001, India

Latitude 26.2473209° Local 03:48:45 PM GMT 10:18:45 AM Longitude 73.020825°

Altitude 179.1 meters Thursday, 23-12-2021

DEAN OFFICE-SCIENCE



CENTRAL LIBRARY- RENOVATION



CENTRAL LIBRARY- RENOVATION

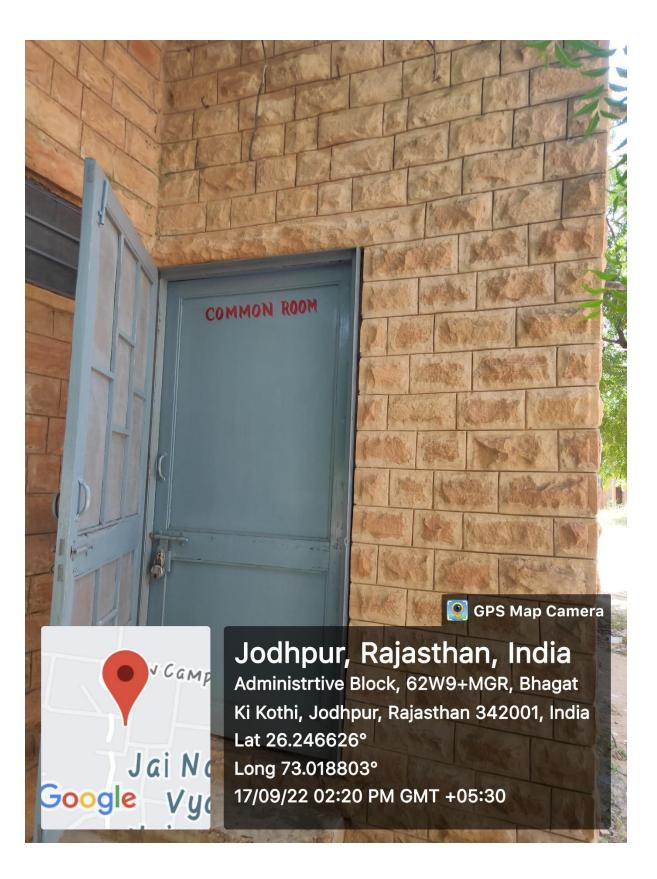








Jodhpur, Rajasthan, India 62R8+5W, Air Force Area, Jodhpur, Rajasthan 342001, India Lat 26.240705° Long 73.017389° 17/09/22 02:26 PM GMT +05:30

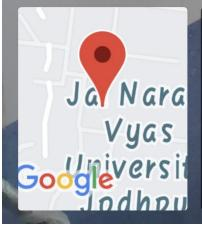




Jodhpur, Rajasthan, India 62W9+HR2, Bhagat Ki Kothi, Jodhpur, Rajasthan 342001, India Lat 26.246452° Long 73.019834° 17/09/22 02:14 PM GMT +05:30



PLEASE PLACE FEMININE HYGIENE ITEMS IN THIS CONTAINER



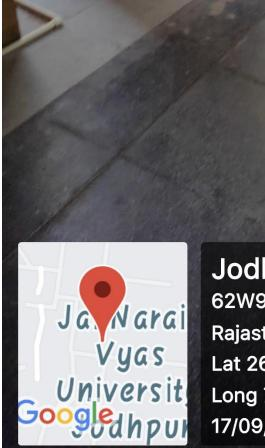
Jodhpur, Rajasthan, India 62W9+9WR, Bhagat Ki Kothi, Jodhpur, Rajasthan 342001, India Lat 26.245538° Long 73.01971° 17/09/22 02:10 PM GMT +05:30



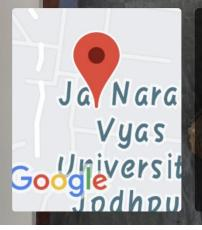
Jodhpur, Rajasthan, India Javarai Vyas Universit Sourcesit Vyas Universit Ogenhput (17/09/22 02:11 PM GMT +05:30) 62W9+9XQ, Bhagat Ki Kothi, Jodhpur,



Jodhpur, Rajasthan, India Javarai Vyas Universit Sodhput 62W9+9XQ, Bhagat Ki Kothi, Joc Rajasthan 342001, India Lat 26.245285° Long 73.019936° 17/09/22 02:11 PM GMT +05:30 62W9+9XQ, Bhagat Ki Kothi, Jodhpur,



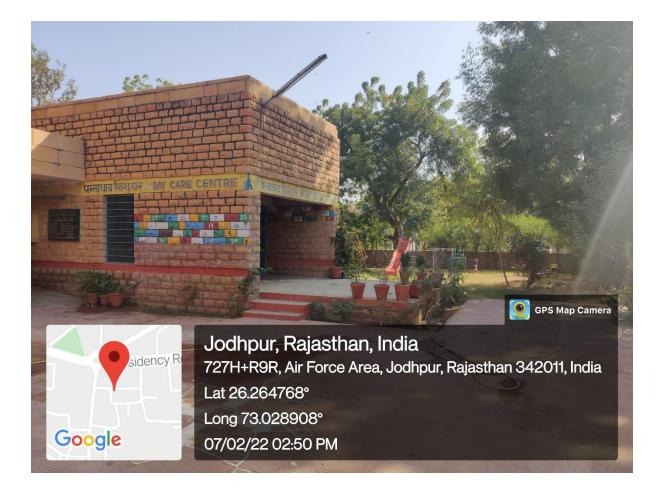
Jackarativyas Jackarativyas Universit Ogledhput



Jodhpur, Rajasthan, India 62W9+9WR, Bhagat Ki Kothi, Jodhpur, Rajasthan 342001, India Lat 26.245512° Long 73.019755° 17/09/22 02:09 PM GMT +05:30








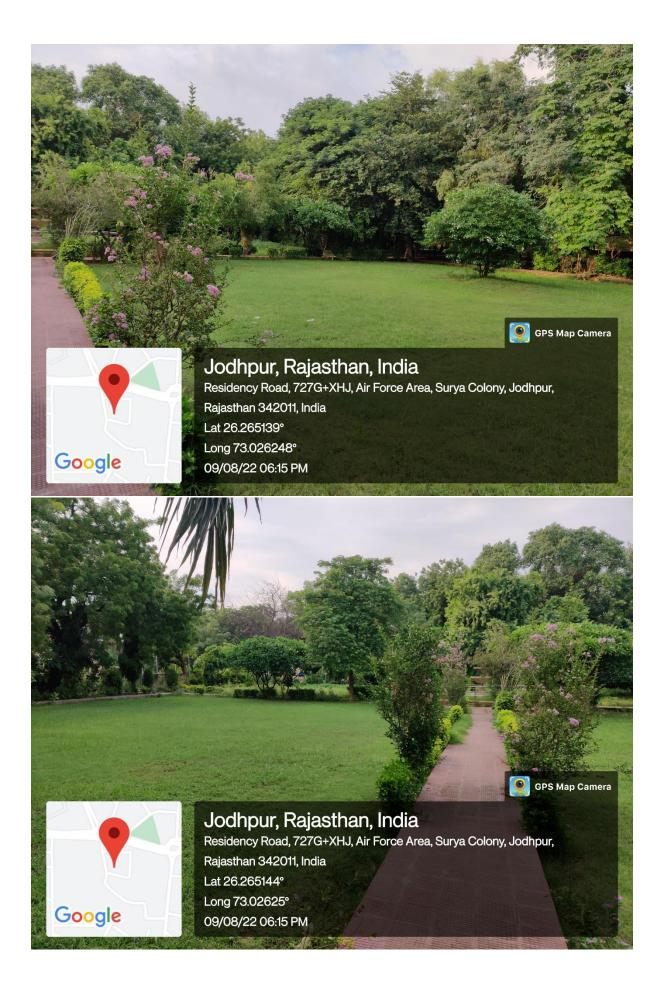






Jodhpur, Rajasthan, India Residency Road, 727G+XHJ, Air Force Area, Surya Colony, Jodhpur, Rajasthan 342011, India Lat 26.265314° Long 73.026236° 09/08/22 06:16 PM







Jodhpur, Rajasthan, India 727G+Q6C, inside JNVU head office, Surya Colony, Jodhpur, Rajasthar 342011, India Lat 26.264482° Long 73.025822° 09/08/22 06:27 PM







GAT


DTHI

ISION

EME Google Jodhpur, Rajasthan, India 62V8+FMH, Air Force Area, Jodhpur, Rajasthan 342001, India Lat 26.243796° Long 73.016421° 08/08/22 12:55 PM



Jodhpur, Rajasthan, India 62V8+FMH, Air Force Area, Jodhpur, Rajasthan 342001, India Lat 26.24398° Long 73.016736° 08/08/22 12:58 PM





62X9+RXC, Air Force Area, Jodhpur, Rajasthan 342001, India

Latitude 26.24727048°

Local 03:52:33 PM GMT 10:22:33 AM Longitude **73.0208589°**

Altitude 195.34 meters Thursday, 23-12-2021



62WC+JJ5, Bhagat Ki Kothi, Jodhpur, Rajasthan 342001, India

Latitude 26.24658421°

Local 03:57:26 PM GMT 10:27:26 AM Longitude 73.02117313°

Altitude 170.1 meters Thursday, 23-12-2021

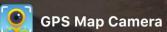


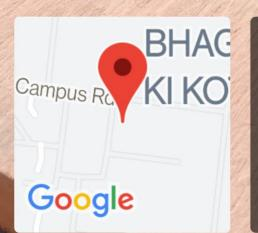
62WC+JJ5, Bhagat Ki Kothi, Jodhpur, Rajasthan 342001, India

Latitude 26.24658462°

Local 03:56:46 PM GMT 10:26:46 AM Longitude **73.02152863°**

Altitude 171.52 meters Thursday, 23-12-2021





Campus RC KIKO Jodhpur, Rajasthan, India बॉटनिकल डिपार्टमेंट, Botony Department, New बॉटनिकल डिपार्टमेंट, Botony Department, New Campus Rd, Bhagat Ki Kothi, Jodhpur, Rajasthan 342001, India Lat 26.247262° Long 73.020238° 20/01/22 02:03 PM



LED ROADLIGHTS INSIDE CAMPUS



82, Jogmaya Colony, Bhagat Ki Kothi, Jodhpur, Rajasthan 342001, India

Latitude 26.248105000000002° Local 10:18:53 AM

GMT 04:48:53 AM

Longitude 73.022678333333333°

Altitude 187.3 meters Tuesday, 04-01-2022


LIQUID WASTE MANAGEMENT SYSTEM



62XC+39M, Bhagat Ki Kothi, Jodhpur, Rajasthan 342001 India

Latitude 26.24744272° Local 03:40:27 PM GMT 10:10:27 AM Longitude 73.02096148°

Altitude 177.74 meters Monday, 27-12-2021




72QP+38R, Ajit Colony, Jodhpur, Rajasthan 342001, India

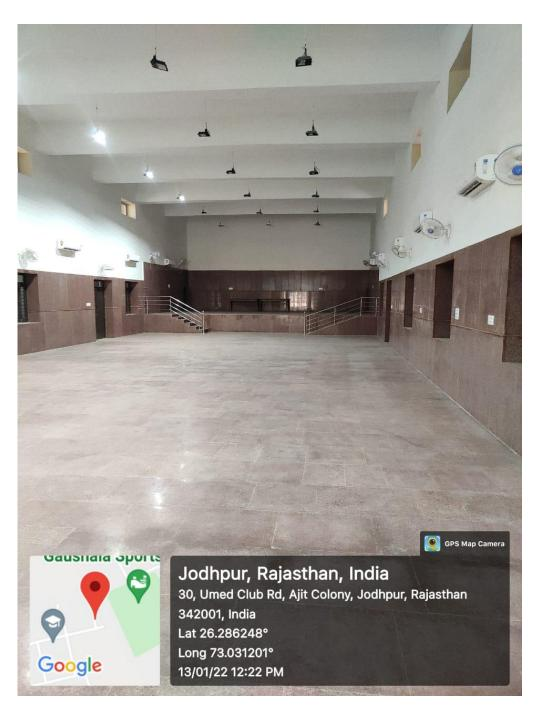
Latitude 26.287203333333333


Local 02:58:30 PM GMT 09:28:30 AM Longitude 73.03602666666667°


Altitude 192.1 meters Friday, 31-12-2021















COMMERCE: JASWANT HALL










Jodhpur, Rajasthan, India 72MH+VVW, Ajit Colony, Jodhpur, Rajasthan 342001, India Lat 26.284631° Long 73.029664° 13/01/22 11:57 AM





Jodhpur, Rajasthan, India 72MH+VVW, Ajit Colony, Jodhpur, Rajasthan 342001, India Lat 26.284772° Long 73.029653° 13/01/22 11:58 AM

RADHAKRISHNAN SEMINAR HALL, VC OFFICE

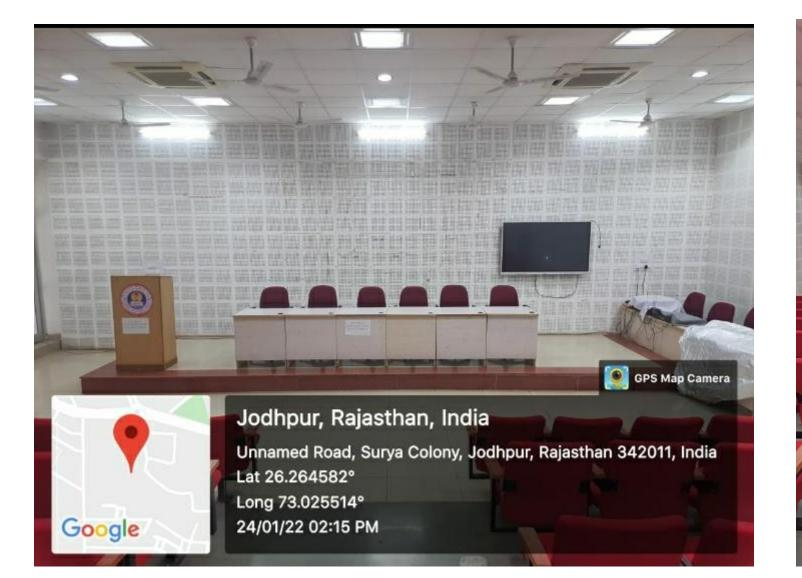








BRAHASPATI BHAWAN, CENTRAL OFFICE





GPS Map Camera

Jodhpur, Rajasthan, India

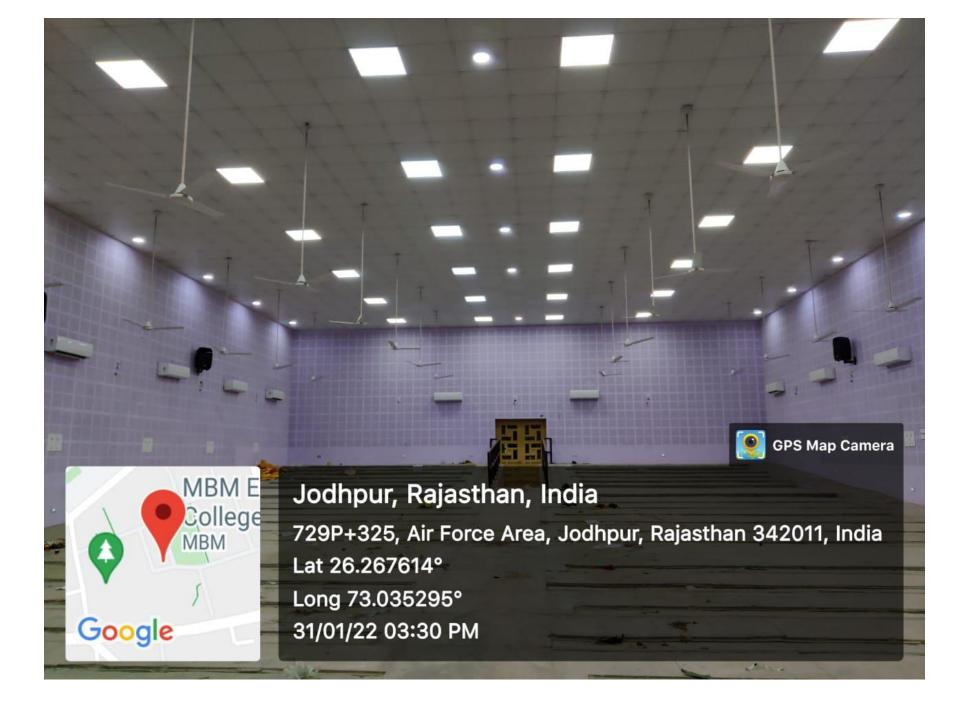
Google

Unnamed Road, Surya Colony, Jodhpur, Rajasthan 342011, India Lat 26.264584° Long 73.025499° 24/01/22 02:15 PM जय नारायण व्यास विश्वविद्यालय, जोधपुर संगोष्ठी कक्ष एवं कुलपति सचिवालय का **शिलान्यास समारोह** शानेवार, 14 मई 011 मुख्य अतिथि : डॉ. अभिषेक मनु सिंघवी सवस्य राज्यसमा श्री भुपेन्द्र कुमार दक, आई.पी.एस. पुलिस ुक्त, जोधपुर आध्यक्षता : प्रे. नवीन माथुर, कुलपति

जय नारायण व्यास विश्वविद्यालय जोधपुर

MBM auditorium





YOGA CENTRE



62XC+766, Bhagat Ki Kothi, Jodhpur, Rajasthan 342001, India

Latitude 26.24809° Local 10:13:53 AM

GMT 04:43:53 AM

Longitude 73.02073166666668°

Altitude 188 meters Tuesday, 04-01-2022



SPORTS FACILITIES



62XF+M75, Bhagat Ki Kothi, Jodhpur, Rajasthan 342001, India

Latitude 26.249621666666666

Local 10:44:53 AM GMT 05:14:53 AM Longitude 73.0236233333333333

Altitude 178.9 meters Monday, 03-01-2022



62XF+M75, Bhagat Ki Kothi, Jodhpur, Rajasthan 342001, India

Latitude 26.249598333333333°

Local 10:44:02 AM GMT 05:14:02 AM Longitude 73.0236283333333333°

Altitude 180.1 meters Monday, 03-01-2022

OUTDOOR STADIUM GROUND




82, Jogmaya Colony, Bhagat Ki Kothi, Jodhpur, Rajasthan 342001, India

Latitude 26.247455°

Local 10:36:16 AM GMT 05:06:16 AM Longitude 73.022976666666666°

Altitude 174.2 meters Monday, 03-01-2022 KNCW BASKET BALL GROUND, GYM





KNCW kho khO GROUND



NEW CAMPUS CRICKET GROUND



AGAT OTHI Google Jodhpur, Rajasthan, India 62WF+VFG New Campus Garden, Air Force Area, Jodhpur, Rajasthan 342001, India Lat 26.247444° Long 73.0242° 25/01/22 01:23 PM

NEW CAMPUS KABADDI GROUND

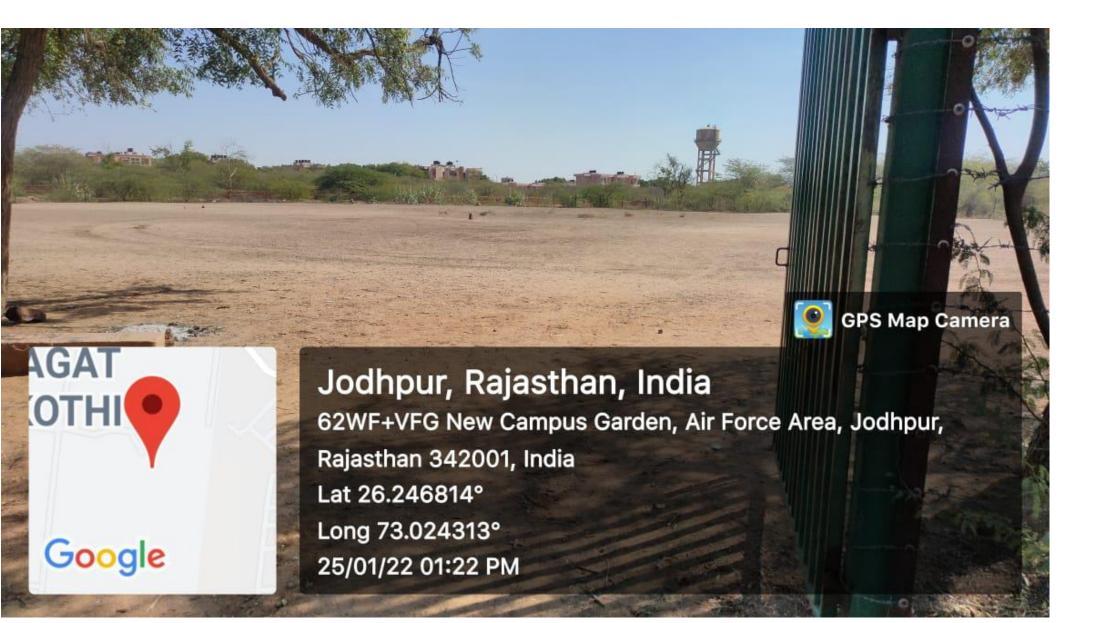


Jodhpur, Rajasthan, India

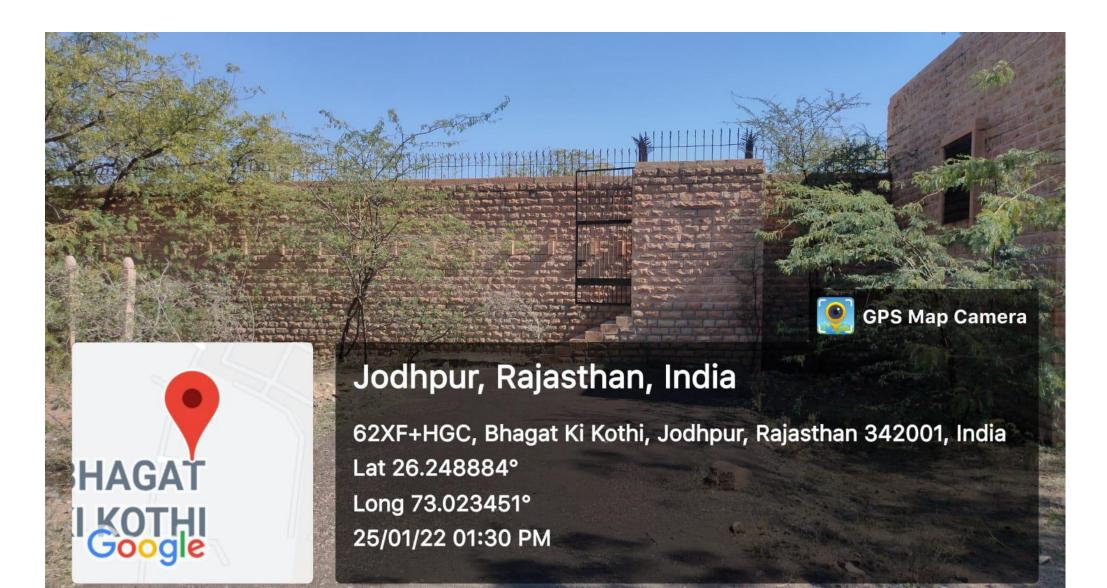
AGA

62XF+M75, Bhagat Ki Kothi, Jodhpur, Rajasthan 342001, India Lat 26.249557° Long 73.023653° 25/01/22 01:34 PM


NEW CAMPUS SOFTBALL GROUND




NEW CAMPUS SWIMMING POOL



OLD CAMPUS SPORTS GROUNDS (ATHELATICS TRACK, FOOTBALL, BASKET BALL)





OLD CAMPUS HANDBALL GROUND



GPS Map Camera

Google

Jodhpur, Rajasthan, India 72PJ+4FR, Ajit Colony, Jodhpur, Rajasthan 342001, India Lat 26.285495° Long 73.031064° 25/01/22 05:15 PM

JAI NARAIN VAYS UNIVERSITY, JODHPUR PRAGYA NIKETAN HOSTEL NO 4

GEO TAGGED PHOTOGRAPHY





Latitude 26.24723505° Local 03:38:13 PM GMT 10:08:13 AM

73.02077451° Altitude 185.89 meters Monday, 27-12-2021

GPS Map Camera Lite

बॉटनिकल डिपार्टमेंट, Botony Department, New Campus Rd, Bhagat Ki Kothi, Jodhpur, Rajasthan 342001, India

Latitude 26.24725419° Local 03:43:37 PM GMT 10:13:37 AM Longitude 73.0201951°

Altitude 176.86 meters Monday, 27-12-2021



GPS Map Camera




Jodhpur, Rajasthan, India

72QM+3Q9, Ajit Colony, Jodhpur, Rajasthan 342001, India Lat 26.287294° Long 73.034436° 31/12/21 02:19 PM

CLASSROOMS- B.ED, M.ED

EPSE & HEPSN CENTRE Jai Narain Vyas University, Jodhpur GPS Map Camera : Complex Jodhpur, Rajasthan, India Bunglaw No 1, near Gaushala Sports Complex, Ajit Colony, Jodhpur, Rajasthan 342006, India Lat 26.286351° Long 73.035885° Google LONY 31/12/21 02:25 PM

PHYSIOTHERAPY CENTRE



PSYCHOLOGY LAB



RESOURCE ROOM



VOCATIONAL ROOM



Lat 26.287411° Long 73.034075°

Google

31/12/21 02:25 PM



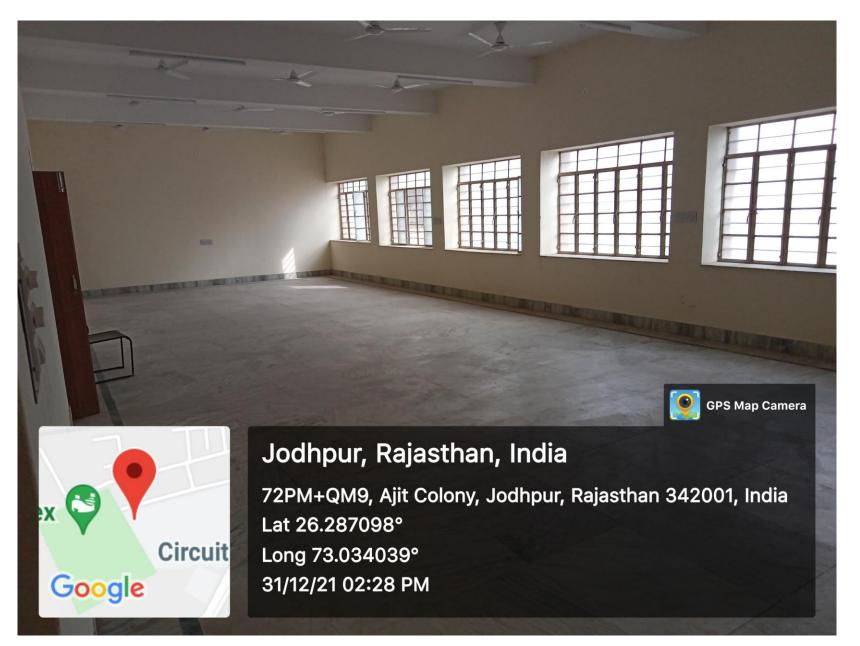
Jodhpur, Rajasthan, India

Circuit

Google

72PM+QM9, Ajit Colony, Jodhpur, Rajasthan 342001, India Lat 26.287118° Long 73.033981° 31/12/21 02:29 PM

NEW HALL





Jodhpur, Rajasthan, India 60/61, Umed Club Rd, Ajit Colony, Jodhpur, Rajasthan 342001, India Lat 26.287401° Long 73.034083° 31/12/21 02:18 PM

GPS Map Camera

ABLEDP

WASHROOM FOR DIVYANGJAN

